

87th Street Parkway & Lackman Road, Lenexa, Kansas







LEASE RATE: \$18/SF NNN | 5,000 SF IN-LINE SPACE

DEMOGRAPHICS

	1 mile	3 miles	5 miles
Estimated Population	15,249	65,510	187,632
Ava Household Income	\$117 622	\$126 157	\$122 970

- Turn key 5,000 SF restaurant space available
- One of Lenexa's best retail locations
- Over 90% occupied shopping center 40,000 SF
- Join Rudy's Tenampa Taqueria, Westlake Hardware, Pride Cleaners and many more
- Great signage and visibility from 87th & Lackman Road
- Great corner location across from major grocery store
- Busy Johnson County site with excellent demographics
- Intersection carries over 34,000 cars per day



For More Information Contact: Exclusive Agents

DARREN SIEGEL | 816.412.7377 | dsiegel@blockandco.com

DANIEL BROCATO | 816.412.7303 | dbrocato@blockandco.com

DAVID BLOCK | 816.412.7400 | dblock@blockandco.com





87th Street Parkway & Lackman Road, Lenexa, Kansas

AERIAL

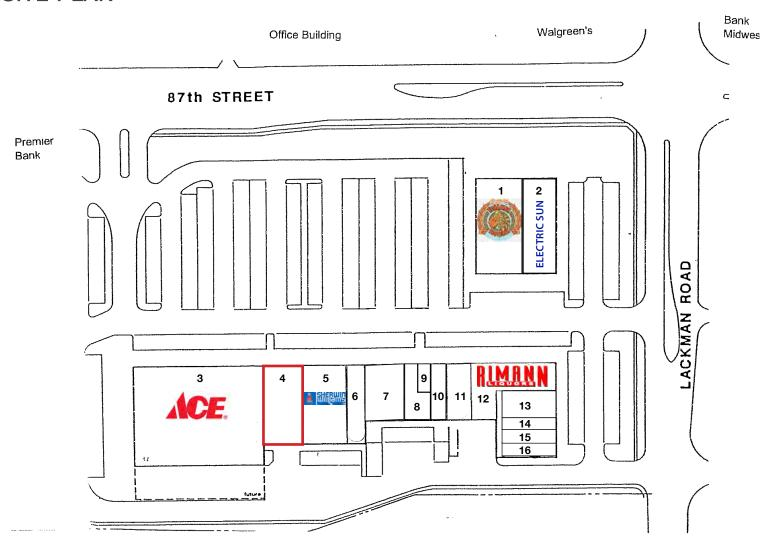






87th Street Parkway & Lackman Road, Lenexa, Kansas



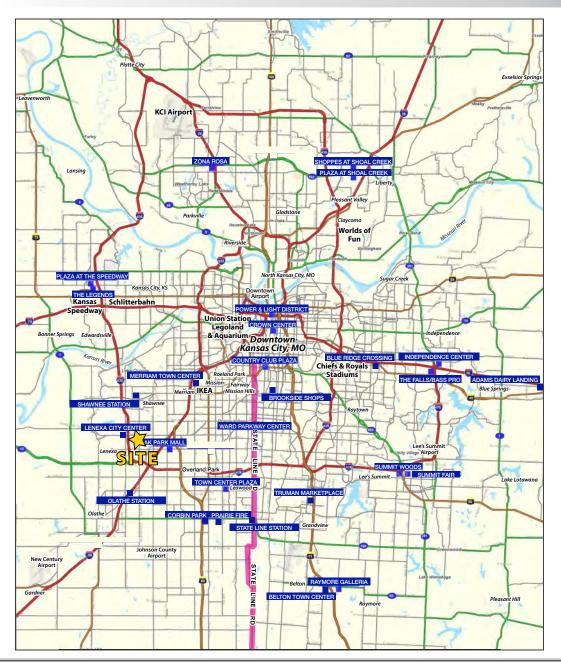


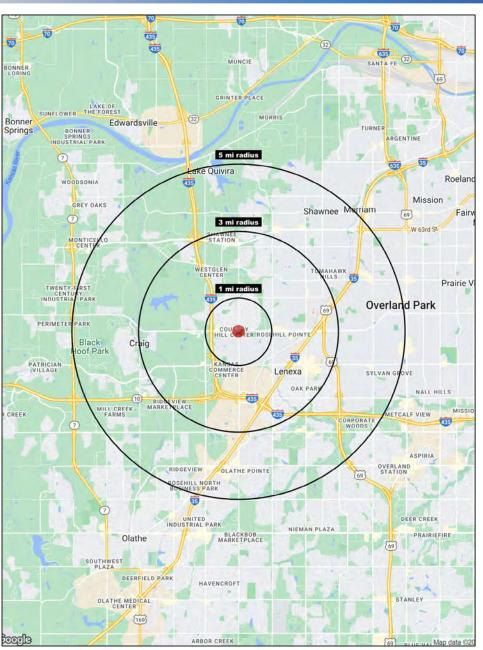
#	Name	SF	Address	
1	Rudy's Tenampa Taqueria	4,678 SF	8710 Lackman Road	
2	Electric Sun Tanning	3,500 SF	8700 Lackman Road	
3	Westlake Hardware	20,329 SF	15225 W. 87th Parkway	
4	AVAILABLE	5,000 SF	15221 W. 87th Parkway	
5	Sherwin Williams	5,625 SF	15217 W. 87th Parkway	
6	Vapor Maven	1,220 SF	15213 W. 87th Parkway	
7	Stem Hair Body Salon	3,500 SF	15205-15209 W. 87th Parkway	
8	Timmer Chiropractic	1,575 SF	15203 W. 87th Parkway	
9	State Farm Insurance	525 SF	15201 W. 87th Parkway	
10	Boba Love	1,400 SF	15131 W. 87th Parkway	
11	Lucky Wok Restaurant	2,100 SF	15129 W. 87th Parkway	
12	Rimann Liquors	4,690 SF	15117 W. 87th Parkway	
13	Pakway Animal Hospital	2,250 SF	8734 Lackman Road	
14	Daylight Donuts	1,050 SF	8736 Lackman Road	
15	Wolf Martial Arts	1,190 SF	8738 Lackman Road	
16	Pride Cleaners	1,260 SF	8740 Lackman Road	





87th Street Parkway & Lackman Road, Lenexa, Kansas









87th Street Parkway & Lackman Road, Lenexa, Kansas

87th Street Parkway & Lackman Road	1 mi radius	3 mi radius	5 mi radius
Lenexa, KS 66215	Tadias	ladias	radias
Population			
2023 Estimated Population	15,249	65,510	187,632
2028 Projected Population	15,565	67,203	195,360
2020 Census Population	15,077	64,288	184,151
2010 Census Population	13,923	59,925	172,692
Projected Annual Growth 2023 to 2028	0.4%	0.5%	0.8%
Historical Annual Growth 2010 to 2023	0.7%	0.7%	0.7%
2023 Median Age	40.7	39.5	39.3
Households			
2023 Estimated Households	6,574	28,318	81,223
2028 Projected Households	6,877	29,765	86,622
2020 Census Households	6,427	27,470	78,850
2010 Census Households	5,634	24,654	72,477
Projected Annual Growth 2023 to 2028	0.9%	1.0%	1.3%
Historical Annual Growth 2010 to 2023	1.3%	1.1%	0.9%
Race and Ethnicity			
2023 Estimated White	83.7%	78.0%	78.6%
2023 Estimated Black or African American	5.7%	8.4%	7.1%
2023 Estimated Asian or Pacific Islander	3.9%	4.0%	4.1%
2023 Estimated American Indian or Native Alaskan	0.2%	0.3%	0.3%
2023 Estimated Other Races	6.6%	9.3%	9.8%
2023 Estimated Hispanic	6.1%	9.3%	9.9%
Income			
2023 Estimated Average Household Income	\$117,622	\$126,157	\$122,970
2023 Estimated Median Household Income	\$105,870	\$97,843	\$99,757
2023 Estimated Per Capita Income	\$50,746	\$54,614	\$53,330
Education (Age 25+)	430,710	Ų3 1,01 1	400,000
2023 Estimated Elementary (Grade Level 0 to 8)	2.3%	2.2%	2.0%
2023 Estimated Some High School (Grade Level 9 to 11)	1.3%	2.2%	2.5%
2023 Estimated Johns Fright School Graduate	11.9%	13.9%	15.5%
2023 Estimated Figit School Graduate 2023 Estimated Some College	21.0%	20.6%	19.5%
2023 Estimated Some College 2023 Estimated Associates Degree Only	6.9%	8.4%	8.3%
· ,			
2023 Estimated Bachelors Degree Only	35.6%	34.0%	32.8%
2023 Estimated Graduate Degree	20.8%	18.7%	19.4%
Business	200	2 207	0.1.10
2023 Estimated Total Businesses	309	3,297	8,140
2023 Estimated Total Employees	2,561	53,180	133,989
2023 Estimated Employee Population per Business	8.3	16.1	16.5
2023 Estimated Residential Population per Business	49.4	19.9	23.0

©2023, Sites USA, Chandler, Arizona, 480-491-1112 Demographic Source: Applied Geographic Solutions 4/2023, TIGER Geography - RS1

